

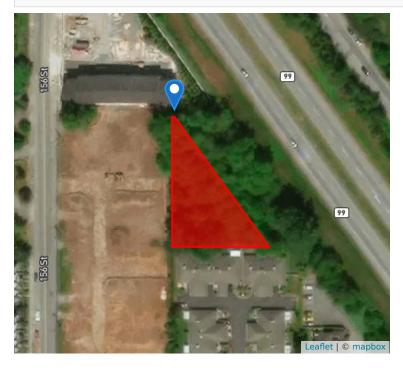
PROPERTY REPORT

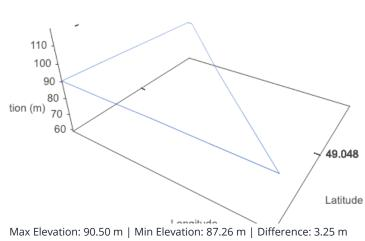
35 2528 156 ST, Surrey V4P 1C7 PID: 030-327-997

FEBRUARY 5, 2019



Property Boundary and Topography





Detailed Tax Report

| Prop Addre Municipalit Area | | 2528 156 ST UNIT# CITY OF SURREY SOUTH SURREY WH | | Neigl SubA | diction hborhood reaCode | KING G F55 | | | |
|---|----------------------------|--|-----------|---------------|--------------------------------|---------------|-------|------------------|--|
| PropertyID PostalCode | | 030-327-997 V4P 0E7 | | Board | dCode | F | | | |
| Property 1 | ax Inforn | nation | | | | | | | |
| TaxRoll Nur Tax Year More PIDS | nber | 5231988753 | | | s Taxes mount Upda | ated | | | |
| 030-327-997 More PIDS2 | | | | | | | | | |
| Legal Info | | | | | | | | | |
| PlanNum | Lot | Block L | | ndDist | Section | Twnship | Range | Meridian | |
| EPS2996 L egal FullD o | 37 | | 36 | | 23 | 1 | | | |
| STRATA LOT | 37, PLAN EF OPERTY IN F | PS2996, SECTION 23, T PROPORTION TO THE U ormation | | | | | | N INTEREST IN TH | |
| | naing Inf | | | | | | | | |
| <mark>Land & Bu</mark> Width Lot Size | fiaing inf | Row Housing (Sin Ownership) | IGLE UNIT | Dept Land | | | | | |
| Land & Bu Width Lot Size Actual Use Year Built BCA Descri WaterConn | ption | • | | | Use | | | | |

BCAData Update01/11/2019Supplementary Property InfoBedRooms3Full Bath1Half Bath31Pool FigCarportGarage S0

| Impro | ovement | Actual Total | | |
|------------------|---|--|--|--|
| \$189, | 000.00 | \$727,000.00 | | |
| Totals | | | | |
| Gross Improve | Exempt Land | Exempt Improve | Municipal Total | |
| \$189,000.00 | \$0.00 | \$0.00 | \$727,000.00 | |
| tals | | | | |
| Gross ImproveSch | Exempt LandSch | Exempt ImproveSch | School Total | |
| \$189,000.00 | \$0.00 | \$0.00 | \$727,000.00 | |
| | \$189, Totals Gross Improve \$189,000.00 tals Gross ImproveSch | Gross ImproveExempt Land\$189,000.00\$0.00talsGross ImproveSchExempt LandSch | \$189,000.00 \$727,000.00 • Totals | |

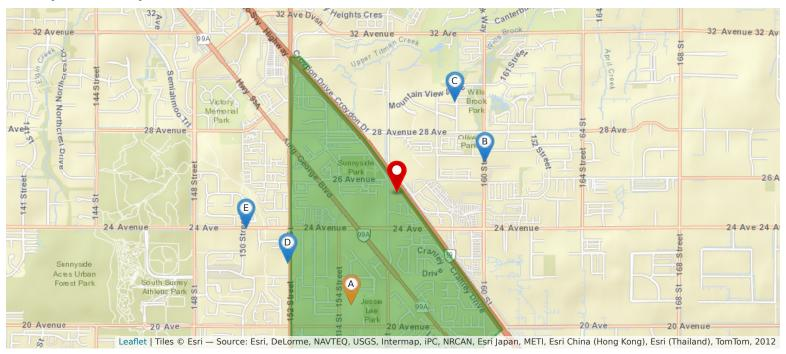
| Sale Date | Sale Price | Document Num | SaleTransaction Type |
|-----------|--------------|--------------|--|
| 2/21/2018 | \$646,000.00 | CA6636521 | IMPRV SINGLE PROPERTY CASH TRANSACT |
| 12/5/2017 | \$0.00 | CA6492309 | REJECT NOT SUITED SALE ANALYSIS |

35-2528 156 ST SURREY V4P 0E7

Area-Jurisdiction-Roll 14-326-5231-98875-3

| | | Total Value | \$727,000 |
|-----------------------|------------------|--|-----------------------------|
| | | Assessed as of 01-07-2018 | |
| | | Land Buildings | |
| | | Previous Year Value Land Buildings | |
| Property information | | Legal description and parcel ID | |
| Year built | 2017 | Strata Lot 37 Plan EPS2996 Section TOGETHER WITH AN INTEREST IN | THE COMMON PROPERTY IN |
| Description | Strata Townhouse | PROPORTION TO THE UNIT ENTITI SHOWN ON FORM V | LEMENT OF THE STRATA LOT AS |
| Bedrooms | 3 | PID: 030327997 | |
| Baths | 4 | | |
| Carports | | Sales history (last 3 years) | |
| Garages | G | 21-02-2018 | \$678,300 |
| Land size | | | |
| First floor area | | | |
| Second floor area | | | |
| Basement finish area | | Manufactured home | |
| Strata area | 1,542 | Width Length | |
| Building storeys | 3 | Total Area | |
| Gross leasable area | | | |
| Net leasable area | | | |
| No.of apartment units | | | |

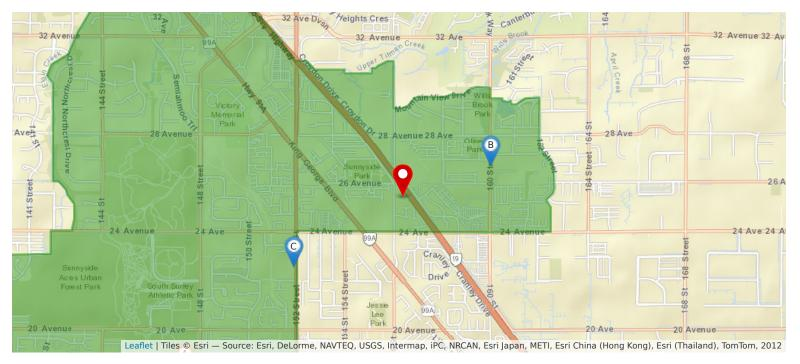
Nearby Elementary Schools



Legend: **Q** Subject Property **Q** Catchment School **Q** Other Schools

Elementary School Catchment: Jessie Lee

| School's Name | Grades Covered | 2016-2017 Rating | 5-year Average Rating | 2016-2017 Rank | 5-year Average Rank | City | Special Notes/Programs | Walking Time | Distance | Driving Time | Transit Time |
|---------------------------|-------------------|---------------------|-----------------------------|-------------------|------------------------|--------|---|-----------------|----------|-----------------|-----------------|
| A Jessie Lee | K - 7 | 6.5 | 5.7 | 335/946 | 471/811 | Surrey | Late French Immersion | 20 mins | 1.6 km | 6 mins | 20 mins |
| B Southridge | K - 7 | 10 | 10 | 1/946 | 1/811 | Surrey | Private Independent School; IB Program (PYP & MYP) | 20 mins | 1.7 km | 8 mins | 12 mins |
| C Sunnyside | K - 7 | 6.3 | 6.3 | 382/946 | 342/811 | Surrey | Montessori | 26 mins | 2.2 km | 11 mins | 18 mins |
| D White Rock Christian | K - 7 | 8.8 | 7.3 | 64/946 | 161/811 | Surrey | Independent Christian School; IB Application Submitted | 19 mins | 1.4 km | 7 mins | 10 mins |
| E Star Of The Sea | K - 7 | 9.1 | 9.4 | 44/946 | 24/811 | Surrey | Catholic Independent School | 21 mins | 1.5 km | 7 mins | 21 mins |
| F Morgan | K - 7 | 7.1 | 7.8 | 229/946 | 106/811 | Surrey | | 37 mins | 3.1 km | 11 mins | 21 mins |



Legend: Q Subject Property Q Catchment School Q Other Schools

Secondary School Catchment: Semiahmoo

| School's Name | Grades Covered | 2016-2017 Rating | 5-year Average Rating | 2016-2017 Rank | 5-year Average Rank | City | Special Notes/Programs | Walking Time | Distance | Driving Time | Transit Time |
|---------------------------|-------------------|---------------------|-----------------------------|-------------------|------------------------|--------|---|-------------------|----------|-----------------|------------------|
| A Semiahmoo | 8 - 12 | 7.5 | 7.6 | 37/253 | 34/246 | Surrey | IB Program (DP) | 42 mins | 3.3 km | 9 mins | 35 mins |
| B Southridge | 8 - 12 | 10 | 9.8 | 1/253 | 4/246 | Surrey | Private Independent School; AP Program | 20 mins | 1.7 km | 8 mins | 12 mins |
| C White Rock Christian | 8 - 12 | n/a | n/a | n/a | n/a | Surrey | Independent Christian School; IB Application Submitted | 19 mins | 1.4 km | 7 mins | 10 mins |
| D Earl Marriott | 8 - 12 | 7.2 | 6.6 | 52/253 | 87/246 | Surrey | French Immersion; AP Program | 29 mins | 2.3 km | 4 mins | 19 mins |
| E Elgin Park | 8 - 12 | 7.1 | 7.4 | 57/253 | 42/246 | Surrey | Enhanced French; AP Program | 57 mins | 4.6 km | 11 mins | 1 hour 6 mins |
| F Sullivan Heights | 8 - 12 | 5.9 | 5.9 | 139/253 | 133/246 | Surrey | | 1 hour 57 mins | 9.4 km | 12 mins | 1 hour 2 mins |

Walkscore

Walk Score: 66 / Somewhat Walkable

Transit Score: 46 / Some Transit

Please click on this link to see more information on this property's walkscore.